


ENVISION SANDY 2050

Community Advisory Committee (CAC) Meeting #5
November 30th, 2022



Agenda

- Envision Sandy2050 Project Updates
- Future Fest Recap
- Developing the Comprehensive Plan
- Comprehensive Plan Process and Schedule
- Next Steps

Project Updates

Vision and Comprehensive Plan Process

Background Report

Where are we now?

2050 Vision

Where do we want to go?

Vision and Comprehensive Plan Process

Background Reports

Where are we now?

2050 Vision

Where do we want to go?

Goals and Policies

How do we get there?

Vision and Comprehensive Plan Process

Background Reports

Where are we now?

2050 Vision

Where do we want to go?

Goals and Policies

How do we get there?

Comprehensive Plan

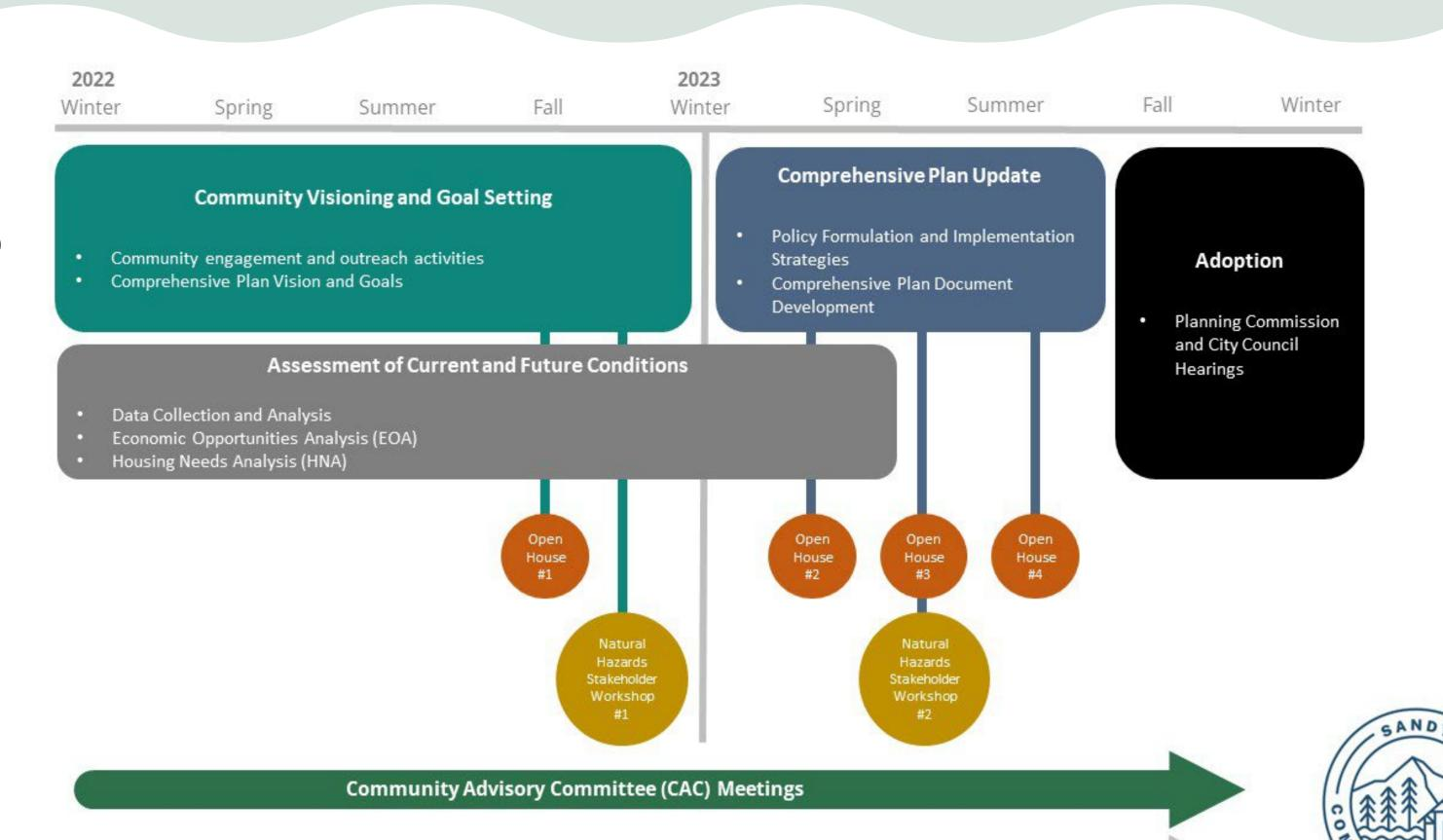
2050 Vision

Background Reports

Goals

Policies

Project Schedule



City Council and Planning Commission Briefings

Future Fest Recap

What we heard...

Community and Culture

- Community Center
- Events/activities for kids and seniors
- Enhance downtown

Governance and Growth Management

- Responsible growth
- Maintain and update current facilities
- Developer responsibility

Housing and Economy

- Small business spaces
- More jobs close to home
- Affordable, safe, and spacious housing

Transportation and Infrastructure

- Wider local streets
- Expand sidewalk network and crossings
- Speed limit reductions and enforcement

Natural Hazards

- Event strategies
- Communication system
- Prevention incentives, ideas, and code enforcement

Parks, Trails, and Natural Resources

- Improve pedestrian and ADA safety
- Weatherized playgrounds and parks
- Continue to improve connectivity of trails and paths

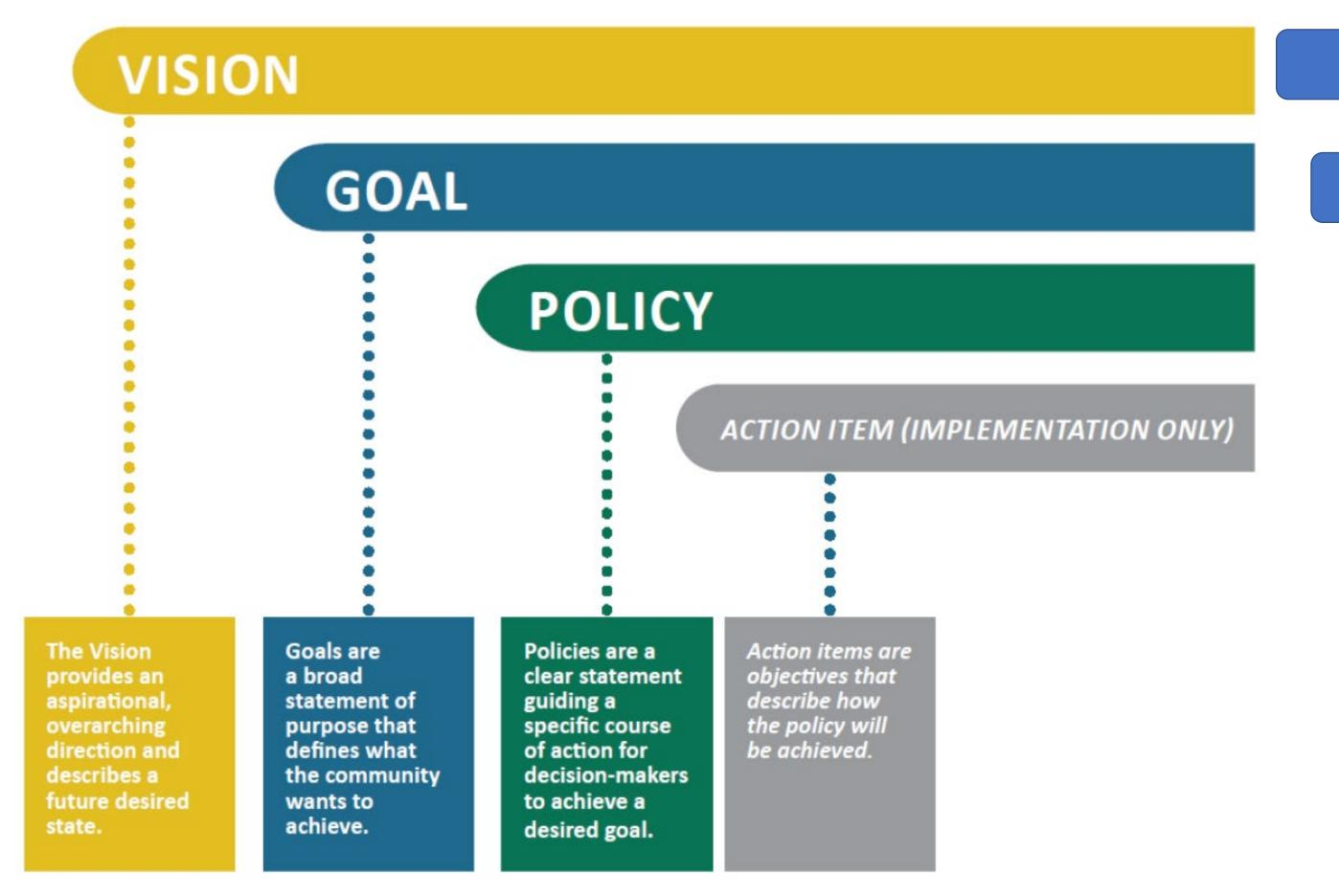


Comments? Reflections?

Developing the Comprehensive Plan

Hierarchy of Content

Sandy Comp Plan



6 Vision Themes

3-5 Goals per Vision Theme

4-10 Policies per Goal

Implementation strategies for policies, as needed

Organization of Content

Vision Theme (Comprehensive Plan Chapter)	Proposed Topic Areas	Statewide Planning Goals								
	Community Engagement	Goal 1: Citizen Involvement (A)								
Community and Culture	Urban Design	Goal 5: Cultural and Historic Resources (A)								
	Civic Amenities									
	Diversity, Equity, Inclusion									
Governance and Growth	Urbanization	Goal 14: Urbanization								
Management	Governance	Goal 2: Land Use Planning								
	Civic involvement	Goal 1: Citizen Involvement (B)								
	Public Safety									
Parks, Trails and Natural Resources	Parks and Recreation	Goal 8: Recreational Needs								
	Natural Resources	Goal 5: Natural Resources and Open Space (B)								
	Biodiversity									
Natural Hazards and Docilioney	Natural Hazards	Goal 7: Natural Hazards								
Natural Hazards and Resiliency	Resiliency	Goal 6: Air, Water and Land Resource Quality								
	Disaster Preparedness									
	Energy	Goal 13: Energy Conservation (A)								
Housing and Economy	Economy	Goal 9 Economic Development								
	Housing	Goal 10: Housing								
Transportation and Infrastructure	Transportation	Goal 12: Transportation								
	Water, Sewer, Stormwater, Utilities	Goal 11: Public Facilities and Services								
	Energy	Goal 13: Energy Conservation (B)								

Sandy Comprehensive Land Use Plan

Sandy

Comprehensive Land Use Plan

Adopted October 20, 1997 Ordinance No. 8-97

As Amended By:

Ordinance 2003-09 Ordinance 2005-02 Ordinance 2008-12 Ordinance 2012-01

Introduction 1 Goal 1 - Citizen Involvement 3 Goal 2 - Land Use 4 Goal 3 & 4 - Agricultural and Forest Land 11 Goal 5 - Open Spaces, Scenic and Historic Areas, and Natural Resources 12 Goal 6 - Air, Water, and Land Resources Quality 17 Goal 7 - Natural Disasters and Hazards 19 Goal 8 - Parks and Recreation 20

THE PLAN

Goal 9 - Economy

Goal 10 - Housing

Goal 11 - Facilities and Services

Goal 13 - Energy Conservation

Goal 12 - Transportation

Goal 14 - Urbanization

Sandy's Plan was originally acknowledged by the Department of Land Conservation and Development (DLCD) in 1982. The preparation of this Policy document, along with a separate "Background Inventory" document and implementing ordinances and maps, has been partially funded through a grant from the Transportation and Growth Management Program (TGM), a joint program of the Oregon Department of Transportation and the Department of Land Conservation and Development.

The Comprehensive Plan is a set of maps, policies, and implementing measures affecting land use within the city limits, and ultimately within the Urban Growth Boundary. The Plan is a guide for both public officials and the general public to define the direction, quality and quantity of future development redevelopment and to evaluate decisions and weigh the possible effects on the future of the community.

Existing Goals and Policies from Supporting Plans

2022 Transportation System Plan (TSP)

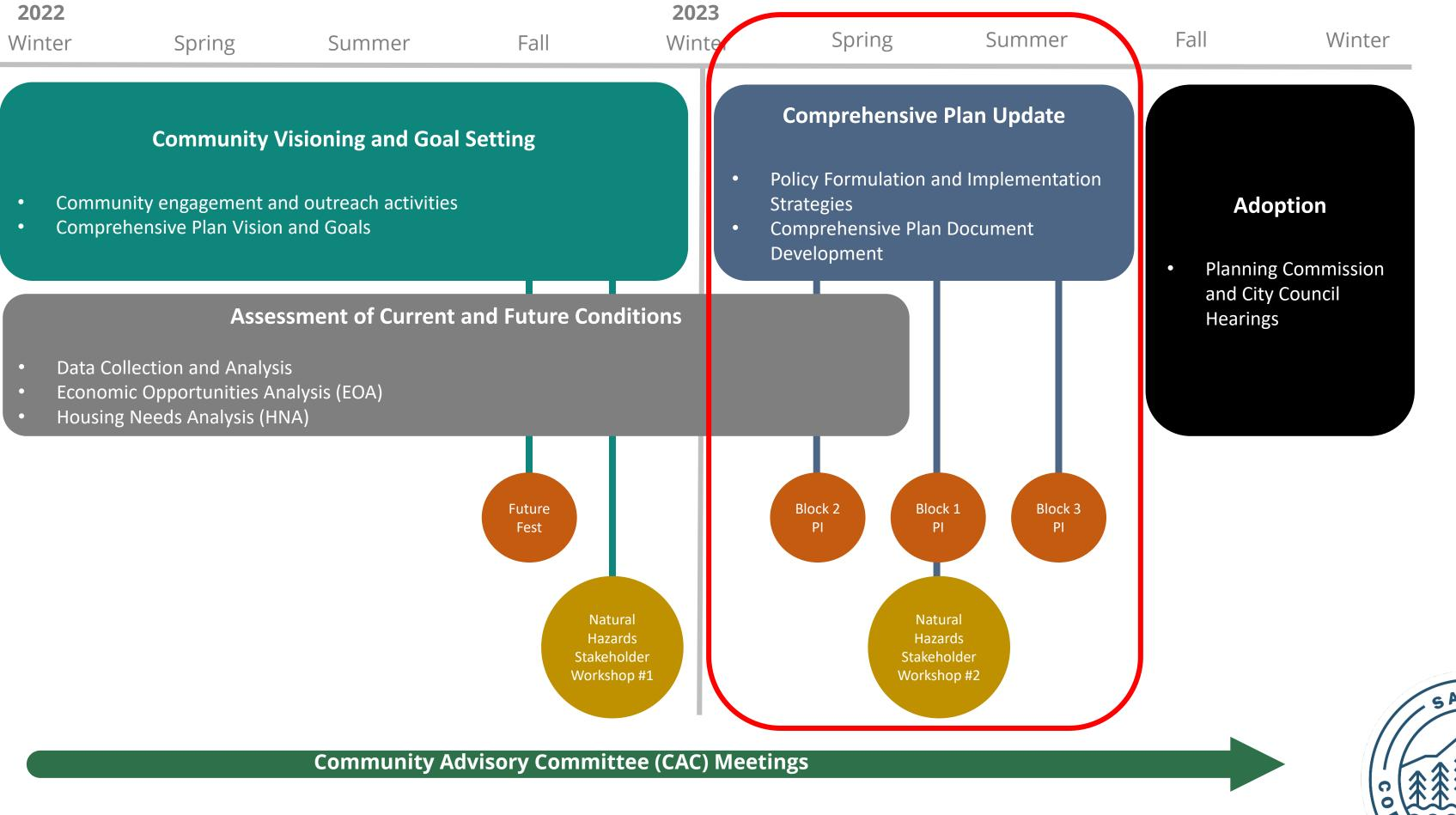
2022 Economic Development Strategy - Forthcoming

2022 Economic Opportunities Analysis - Forthcoming

2022 Housing Needs Analysis - Forthcoming

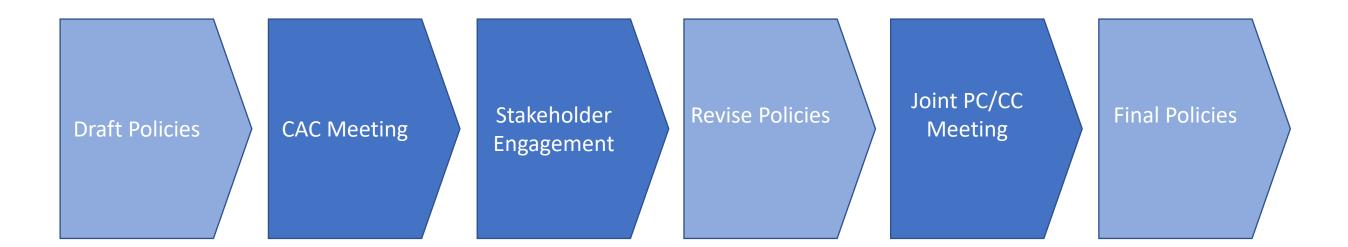
2021 Parks and Trails Master Plan

Comprehensive Plan Process and Schedule

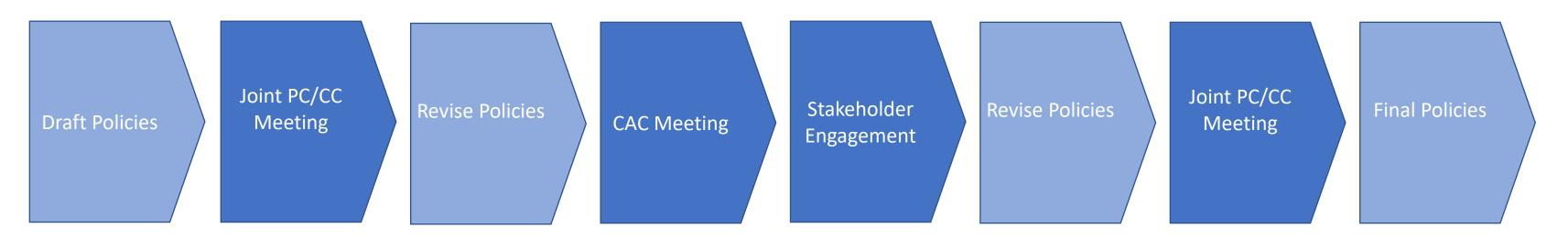




Block Process: Scenario 1



Block Process: Scenario 2



			2022 2023																	
	Task	Jan	Feb	Mar	Apr May Jun		Aug Sep	Oct	Nov D	ec Ja	n F	eb Mar	Apr Ma	ay Jur			Sep	Oct N	lov De	2C
1	Project Management						<u> </u>													
1.1	Project Kick-off	•	Т	•				\top		\top	Т									
1.2	Project Administration																			
2	Existing Conditions Assessment																			
2.1	Data Collection and Analysis																			
2.2	Housing Spanshot																			
2.2	Housing Snapshot																			
2.3	SWOT Analysis				•															
_		_				_					_									
3	Economic Opportunities Analysis and Housing Needs Analysis																			
3.1	Economic Opportunities Analysis (EOA)				•		0	•												
3.2	Housing Needs Analysis (HNA)	1																		
									•			•								
4	Community Engagement																			
5	Visioning and Goal Setting																			
5.1	Sandy 2045 Vision and Goals					•	07	t	•*											
		$oldsymbol{ol}}}}}}}}}}}}}}}}}}$					A													
6	Comprehenisve Plan											$X \supseteq$	X							
6.1	Policy Formulation and Implementation Strategies									2	*	• *		*)						
	Common boundary Blog Boundary									X		X	X		- 1	`				
6.2	Comprehensive Plan Development																			
7	Adoption																A	A	A A	
				+						+	-									
•	Team Kickoff																			
	CAC and Advisory Board Meetings										4		\rightarrow		Draft	Policie	es	CA	C Meetii	ing
	PC/CC Briefings (8)																			
7	Open Houses (4)																			
*	Stakeholder Workshops (2)																			

oint PC/CC Meeting Final Policies

Next Steps

- Natural Hazards Stakeholder Workshop #1
 - December 12th, 9:00 -3:30 p.m. at the Sandy Community Center
- 2023 CAC Meeting Format

Any last questions?

Thank You!